2022 Q3.2 Map Data Release Notes

NORTH AMERICA



DISCLAIMER: Not all data components are available in all products or solutions. Additional licenses may apply for specific data content.

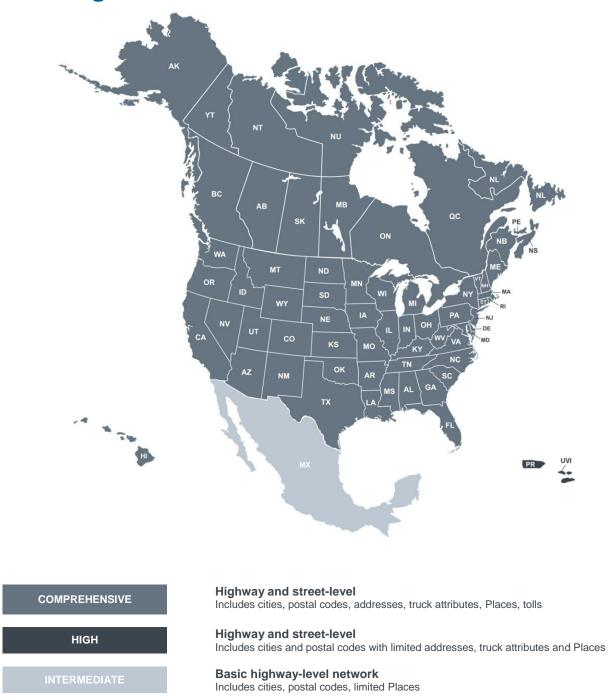
© 2019, Trimble Inc. All rights reserved Trimble, the Globe & Triangle Logo, PC*MILER, CoPilot, Appian, and MileOn are trademarks of Trimble Inc., registered in the United States Patent and Trademark Office and/or in other countries. All other trademarks are the property of their respective owners.

Table of Contents

1.	General Routing and Map Data	3
2.	ZIP/Postal Code & City Point Data	16
3.	SPLC Data	19
4.	Toll Data	20
5.	Places Data	23
6.	Energy Data	25
7.	Contact Information	28

2022 Q3.2 North America General Routing and Map Data

Coverage & Statistics



		T-LEVEL K IN MILES		AY-LEVEL K IN MILES	LEVEL OF
	22Q3.2	previous	22Q3.2	previous	COVERAGE
UNITED STATES	7,060,191	7,051,160	874,752	874,164	Comprehensive
PUERTO RICO	26,024	26,024	3,079	3,079	High
US VIRGIN ISLANDS	1,386	1,386	199	199	High
CANADA	965,338	965,211	143,363	143,279	Comprehensive
MEXICO	368,097	368,103	98,597	98,597	Intermediate

	ADDRESS COVERAGE*		
	22Q3.2	previous quarter	
UNITED STATES	3,323,053 miles of addressed roads	3,324,464 miles of addressed roads	
PUERTO RICO	1,675 miles of addressed roads	1,675 miles of addressed roads	
US VIRGIN ISLANDS	There are no addressed roads in the US Virgin Islands a		
CANADA	288,935 miles of addressed roads	288,935 miles of addressed roads	
MEXICO There are no addressed roads in Mexico at this time		d roads in Mexico at this time	

*Excludes highways and any other roads that don't have actual house numbers.

Summary of Key Updates

Updates in this North America data release include:

- Updates to the road network were made in 435 counties
- **33** new construction road projects were added
- Truck attributes were updated; totaling more than 900,000 miles
- Truck through-travel restrictions were updated within 146 city limits
- Weight limits were updated in Minnesota, New Hampshire & New York
- Tolls were updated to reflect new rates in Florida, Illinois, Louisiana, Oklahoma,
 Virginia & Washington
- City points and postal codes were updated for the US and Canada
- 3,714 new POIs were added to the Places Database (1,174 distribution centers, 1,929 retail storefront, 1 intermodal facilities, 608 manufacturing plants, 1 truck repairs, and 1 truck stops)
- **3,354 new site locations** were coded (1,049 distribution centers, 1,734 retail storefront, 1 intermodal facilities, 566 manufacturing plants, 1 truck repairs, and 3 truck stops)
- More than **450 customer reported issues** were fixed
- More than 550 miles of new highway-level network was added to the United States

Select Regional Updates

The release notes are grouped into the following regions. Please note that only select updates are summarized. Other enhancements may also be included in this release.



ALASKA

Region	NEW CONSTRUCTION & OTHER UPDATES	
ALASKA	 Updates to the road network were made in the following counties: Kodiak Island Borough, Prince of Wales-Hyder Census Area 	

EASTERN region

State	NEW CONSTRUCTION & OTHER UPDATES
CONNECTICUT	• Updates to the road network were made in the following county: Windham
MASSACHUSETTS	• Tyler Street, Dalton Avenue and Woodlawn Avenue Roundabout – The intersection of Tyler Street, Dalton Avenue and Woodlawn Avenue was reconfigured into a roundabout. Pittsfield, MA <i>42.456413N</i> , <i>73.233961W</i>
MARYLAND	Updates to the road network were made in the following county: Baltimore City
NEW JERSEY	 West Morris Street and Spring Street Roundabout – The intersection of West Morris Street and Spring Street was reconfigured into a roundabout. Morristown, NJ 40.797676N, 74.47808W Updates to the road network were made in the following counties: Bergen, Middlesex
NEW YORK	 I-81, US-11 and Old Front Street – The junction of I-81's eastbound ramps with US-11 and Old Front Street was reconfigured into a roundabout. Binghamton, NY 42.126511N, 75.907048W Updates to the road network were made in the following counties: Erie, Rensselaer, Schoharie, Yates
PENNSYLVANIA	 Oliver Road, Flower Road and Hamot Road Roundabout – The intersection of Oliver Road, Flower Road and Hamot Road was reconfigured into a roundabout. Eire, PA 42.029273N, 80.092594W North 7th Street and Reily Street Roundabout – The intersection of North 7th Street and Reily Street was reconfigured into a roundabout. Harrisburg, PA 40.273955N, 76.88482W US-222, PA-863 and Farmington Road Roundabout – The intersection of US-222, PA-863 and Farmington Road was reconfigured into a roundabout. Breinigsville, PA 40.544312N, 75.672052W Updates to the road network were made in the following counties: Berks, Crawford
VIRGINIA	Transform 66 Project, I-495 and I-66 Flyover – A new flyover ramp from northbound I-495 to westbound I-66 replacing an old cloverleaf ramp. Falls

Church, VA 38.881441N, 77.221197W

State	TRUCK-SPECIFIC UPDATES
CONNECTICUT	 Truck through-travel restrictions were updated in the following areas: Preston
DELAWARE	Truck through-travel restrictions were updated in the following areas: Fenwick Island, Harrington, Lewes, Milton, Rehoboth Beach
MASSACHUSETTS	 Truck through-travel restrictions were updated in the following areas: Boylston, East Brookfield, Edgartown, Huntington, Oakham
NEW HAMPSHIRE	 Posted weight limits were reviewed and updated Truck through-travel restrictions were updated in the following areas: Auburn, Haverhill
NEW JERSEY	 Truck through-travel restrictions were updated in the following areas: Allamuchy, Belvidere, Bethlehem, Bordentown City, Califon, Clinton, Cranbury, Delanco, Elk Township, Franklin Twp (Hunterdon Co), Franklin Twp (Warren Co), Green, Hamburg, Harmony, Haworth, High Bridge, Lambertville, Lawnside, Long Beach, Magnolia, Mine Hill, Monmouth Beach, Moonachie, Mountain Lakes, Netcong, North Wildwood, Oaklyn, Pennington, Quinton, Riverdale, Saddle River, Shrewsbury Twp, South Harrison, Springfield Township (Burlington Co.), Stanhope, Westville, Weymouth, Wildwood Crest, Woodbury Heights, Woodlynne, Woodstown, Brigantine, Haddon Heights
NEW YORK	 Posted weight limits were reviewed and updated Truck through-travel restrictions were updated in the following areas: Amenia, Bergen, Caledonia, Canajoharie, Chatham, Chautauqua, Copake, Cuba, East Bloomfield, Galway, Geneva, Greenport, Hancock, Jerusalem, Lake George, Manheim, Minisink, Mohawk, North Collins, Oxford, Spencer, Stanford, Tuxedo, Village of Chester, Waterloo, Wayland, Yorkshire
PENNSYLVANIA	• Truck through-travel restrictions were updated in the following areas: Bechtelsville, Boyertown, Bradford, Chalfont, Connoquenessing, Cornwall, Dallas, Decatur, Deer Creek, East Allen, East Brady, Elk, Franklin, Granville, Greencastle, Hummelstown, Irwin, Jackson, Jefferson, Kittanning, Lemoyne, Manheim, Millcreek, Millvale, Mount Pleasant, Northumberland, Pequea, Port Vue, Rockland, Rush, Saegertown, Sewickley, Shenango, Upper Paxton, Warrington Township, Washington, West Vincent, Zelienople, Hempfield Township (West. Co.)
VERMONT	 Truck through-travel restrictions were updated in the following areas: Benson, Groton, Leicester, Lewis, Searsburg

HAWAII

State	NEW CONSTRUCTION & OTHER UPDATES
HAWAII	• Updates to the road network were made in the following county: Honolulu

MIDWEST region

State	NEW CONSTRUCTION & OTHER UPDATES
ILLINOIS	• Updates to the road network were made in the following counties: Bond, Bureau, Christian, Coles, De Witt, Edwards, Effingham, Franklin, Fulton, Gallatin, Greene, Hamilton, Hancock, Henry, Iroquois, Jackson, Jefferson, Jersey, Jo Daviess, Kankakee, Knox, Lawrence, Lee, Livingston, Logan, Macoupin, Madison, Marion, Massac, McDonough, Menard, Mercer, Montgomery, Morgan, Moultrie, Perry, Pope, Pulaski, Putnam, Saline, Schuyler, Scott, Shelby, Stark, Stephenson, Warren, Washington, Wayne
INDIANA	 1st Avenue, South Airport Road, G Avenue East and G Avenue West Roundabout – The intersection of 1st Avenue, South Airport Road, G Avenue East and G Avenue West was reconfigured into a roundabout. Seymour, IN 38.937835N, 85.907669W I-65 Exit 131 Diverging Diamond Interchange – A new diverging diamond interchange connecting County Route E 550 S to I-65. Whitestown, IN 39.960689N, 86.370244W
IOWA	 I-380 Exit 0 Flyover – A new flyover ramp from southbound I-380 to eastbound I-80. Oxford, IA <i>41.694805N</i>, <i>91.641091W</i> Updates to the road network were made in the following county: Cherokee
KENTUCKY	 Richwood Road Interchange Improvements – US-25 was realigned between Duffel Lane and Logistics Boulevard. Walton, KY 38.918049N, 84.625879W KY-338, Triple Crown Boulevard and Grand National Boulevard Roundabout – The intersection of KY-338, Triple Crown Boulevard and Grand National Boulevard was reconfigured into a roundabout. Walton, KY 38.913444N, 84.635802W I-165 Exit 33 – The interchange of I-165 and US-231 was reconfigured from a cloverleaf junction to a diamond interchange. Cromwell, KY 37.298243N, 86.738782W Updates to the road network were made in the following counties: Adair, Ballard, Barren, Bath, Bell, Bourbon, Boyd, Bracken, Breathitt, Breckinridge, Butler, Caldwell, Calloway, Carlisle, Carroll, Carter, Casey, Christian, Clark, Clay, Clinton, Crittenden, Elliott, Estill, Fleming, Floyd, Franklin, Fulton, Gallatin, Grant, Graves, Grayson,

	Green, Greenup, Hancock, Harlan, Harrison, Hart, Henderson, Henry, Hickman, Hopkins, Jackson, Johnson, Knott, Knox, Larue, Laurel, Lawrence, Lee, Leslie, Letcher, Lewis, Lincoln, Livingston, Logan, Lyon, Magoffin, Marion, Marshall, Martin, Mason, McCracken, Menifee, Mercer, Metcalfe, Monroe, Montgomery, Morgan, Muhlenberg, Nicholas, Ohio, Owen, Owsley, Perry, Pike, Powell, Pulaski, Robertson, Russell, Simpson, Taylor, Todd, Trigg, Trimble, Union, Washington, Wayne, Webster, Whitley, Wolfe
MICHIGAN	 West 8 Mile Road and Currie Road Roundabout – The intersection of West 8 Mile Road and Currie Road was reconfigured into a roundabout. Northville, MI 42.433843N, 83.590356W Updates to the road network were made in the following county: Wexford
MINNESOTA	Updates to the road network were made in the following counties: McLeod, Washington
MISSOURI	Updates to the road network were made in the following counties: Christian, Clay, Pemiscot
OHIO	 Mansfield Lucas Road, South Illinois Avenue and East Cook Road Roundabout – The intersection of Mansfield Lucas Road, South Illinois Avenue and East Cook Road was reconfigured into a roundabout. Mansfield, OH 40.733868N, 82.485909W Tuley Road, Grand Boulevard, Hancock Avenue, Hamilton Mason Road and Tylersville Road Roundabout – The intersection of Tuley Road, Grand Boulevard, Hancock Avenue, Hamilton Mason Road and Tylersville Road was reconfigured into a roundabout. Hamilton, OH 39.381311N, 84.535729W OH-309 and South Thayer Road Roundabout – The intersection of OH- 309 and South Thayer Road was reconfigured into a roundabout. Lima, OH 40.731128N, 84.013194W OH-309 and County Route 222 Roundabout – The intersection of OH- 309 and County Route 222 was reconfigured into a roundabout. Lima, OH 40.731941N, 83.934314W Updates to the road network were made in the following counties: Columbiana, Fulton, Richland, Summit
WISCONSIN	• Updates to the road network were made in the following counties: Barron, Bayfield, Calumet, Crawford, Dunn, Forest, Grant, Iowa, Jackson, Kenosha, Marathon, Marquette, Monroe, Oconto, Pierce, Portage, Price, Sawyer, Taylor, Winnebago

State	TRUCK-SPECIFIC UPDATES
ILLINOIS	 Truck through-travel restrictions were updated in the following areas: Stone Park
IOWA	 Truck through-travel restrictions were updated in the following areas: Evandale, Osceola
KENTUCKY	 Truck through-travel restrictions were updated in the following areas: Prospect
MICHIGAN	 Truck through-travel restrictions were updated in the following areas: Kalkaska, Whiteford
MINNESOTA	Posted weight limits were reviewed and updated
ОНЮ	 Truck through-travel restrictions were updated in the following areas: German
WISCONSIN	 Truck through-travel restrictions were updated in the following areas: Hartland, Mount Horeb

NORTHWEST region

State	NEW CONSTRUCTION & OTHER UPDATES	
OREGON	 Updates to the road network were made in the following counties: Clatsop, Grant 	
WASHINGTON	Updates to the road network were made in the following counties: Asotin, Pacific, Pend Oreille	

PLAINS and ROCKIES region

State	NEW CONSTRUCTION & OTHER UPDATES		
COLORADO	 CO-21 and Research Parkway Diverging Diamond Interchange – The junction of CO-21 and Research Parkway was reconfigured from an at grade intersection to a diverging diamond interchange. Colorado Springs, CO 38.956549N, 104.727457W Fountain Mesa Road, Caballero Avenue and Fortman Avenue Roundabout – The intersection of Fountain Mesa Road, Caballero Avenue and Fortman Avenue was reconfigured into a roundabout. Fountain, CO 38.723352N, 104.699633W Updates to the road network were made in the following counties: Alamosa, Baca, Cheyenne, Conejos, Dolores, Douglas, Jackson, Kiowa, Las Animas, Lincoln, Moffat, Phillips, Rio Grande, Summit 		
IDAHO	• I-15 Exit 113 – The interchange of I-15 and US-26 was reconfigured from a diamond into a dumbbell style interchange. Idaho Falls, ID <i>112.120937W</i> ,		

	 43.439028N Updates to the road network were made in the following county: Bonner
	• Opdates to the road network were made in the following county. Bornier
KANSAS	Updates to the road network were made in the following county: Smith
	• US-93 and MT-503 – The intersection of US-93 and MT-503 was
MONTANA	reconfigured from a roundabout into a dumbbell shaped interchange. Evergreen, MT 48.186744N, 114.333506W
	• Updates to the road network were made in the following county: Madison
	Hickman Road, South 68th Street and South Chestnut Street
	Roundabout – The intersection of Hickman Road, South 68th Street and
NEBRASKA	South Chestnut Street was reconfigured into a roundabout. Hickman, NE
	40.625206N, 96.629267W
	• Updates to the road network were made in the following counties: Aurora,
SOUTH DAKOTA	Buffalo, Charles Mix

State	TRUCK-SPECIFIC UPDATES		
COLORADO	Truck through-travel restrictions were updated in the following areas: Manitou Springs		
IDAHO	Truck through-travel restrictions were updated in the following areas: American Falls		
KANSAS	• Truck through-travel restrictions were updated in the following areas: City Mission		
NEBRASKA	 Truck through-travel restrictions were updated in the following areas: Ogallala 		

SOUTH region

State	NEW CONSTRUCTION & OTHER UPDATES		
ALABAMA	 Greenbrier Parkway Extension – Greenbrier Parkway has been extended from County Route 24 to County Route 71. Athens, AL 34.725407N, 86.886832W Updates to the road network were made in the following counties: Bullock, Butler, Chilton, Clarke, Cleburne, Colbert, Covington, Dale, Dallas, De Kalb, Escambia, Etowah, Fayette, Franklin, Geneva, Hale, Lauderdale, Lawrence, Lee, Lowndes, Macon, Marengo, Marion, Monroe, Randolph, Russell, Sumter, Talladega, Tallapoosa, Walker, Washington, Winston 		

FLORIDA	 Cooper Creek Boulevard and Pendery Place Roundabout – The intersection of Cooper Creek Boulevard and Pendery Place was reconfigured into a roundabout. Bradenton, FL 27.397463N, 82.453099W Updates to the road network were made in the following counties: Baker, Gulf, Jefferson, Miami-Dade 			
GEORGIA	• Updates to the road network were made in the following counties: Appling , Clarke , Coffee , Colquitt , Cook , Crisp , Dodge , Dooly , Grady , Jeff Davis			
MISSISSIPPI	• Updates to the road network were made in the following counties: Adams, Alcorn, Attala, Benton, Bolivar, Calhoun, Carroll, Chickasaw, Choctaw, Claiborne, Clarke, Clay, Copiah, Covington, Forrest, Franklin, Greene, Grenada, Holmes, Itawamba, Jasper, Jefferson, Jefferson Davis, Kemper, Lawrence, Leake, Lee, Lincoln, Lowndes, Marion, Marshall, Monroe, Montgomery, Neshoba, Newton, Noxubee, Oktibbeha, Panola, Pearl River, Perry, Pontotoc, Prentiss, Quitman, Simpson, Smith, Tippah, Tishomingo, Union, Walthall, Warren, Washington, Wayne, Webster, Wilkinson, Winston, Yalobusha, Yazoo			
NORTH CAROLINA	• Updates to the road network were made in the following county: Burke			
OKLAHOMA	• Updates to the road network were made in the following counties: Beaver, Beckham, Blaine, Choctaw, Cotton, Craig, Ellis, Grant, Greer, Harmon, Jefferson, Kay, Kiowa, Marshall, Mayes, Murray, Pawnee, Pontotoc, Tillman, Woods			
SOUTH CAROLINA	• Updates to the road network were made in the following counties: Allendale, Chesterfield, Clarendon, Darlington, Fairfield, Greenwood, Marion, Saluda, Union			
TENNESSEE	 Tallant Road, Asher Village Drive and Asher Lane Roundabout – The intersection of Tallant Road, Asher Village Drive and Asher Lane was reconfigured into a roundabout. Collegedale, TN 35.05338N, 85.04139W Updates to the road network were made in the following counties: Crockett, Fentress, Pickett 			
TEXAS	• Updates to the road network were made in the following counties: Angelina, Bailey, Camp, Crosby, Dallas, Delta, Floyd, Franklin, Gregg, Hale, Irion, Jasper, Kerr, Lamar, Lamb, Milam, Mills, Morris, Motley, Newton, Red River, Sabine, San Augustine, San Saba, Shelby, Terry, Trinity, Tyler, Upshur			
VIRGINIA	 Updates to the road network were made in the following counties: Accomack, Alleghany, Amherst, Appomattox, Augusta, Bristol, Buckingham, Carroll, Charlotte, Clarke, Colonial Heights, Covington, Craig, Dickenson, Emporia, Essex, Franklin City, Galax, Giles, Highland, Hopewell, Lee, Lexington, Lunenburg, Madison, Martinsville, Mathews, Mecklenburg, Nelson, Newport News, Northampton, Northumberland, Norton, Nottoway, Page, Petersburg, Poquoson City, Prince Edward, Prince George, Rappahannock, Rockbridge, Scott, Tazewell, Warren, Washington, Westmoreland, Wise, Wythe 			

State	TRUCK-SPECIFIC UPDATES		
ALABAMA	 Truck through-travel restrictions were updated in the following areas: Rainsville 		
FLORIDA	Truck through-travel restrictions were updated in the following areas: LaBelle		
TEXAS	Truck through-travel restrictions were updated in the following areas: Gladewater		

SOUTHWEST region

State	NEW CONSTRUCTION & OTHER UPDATES			
ARIZONA	 Gateway Freeway Extension – Gateway Freeway has been extended from Ellsworth Road to Ironwood Road. San Tan Valley, AZ 33.301552N, 111.616426W I-10 Exit 114 Diverging Diamond Interchange – The junction of I-10 and Miller Road was reconfigured from a diamond to a diverging diamond interchange. Buckeye, AZ 33.43358N, 112.59086W AZ-202 (Santan Freeway) Exit 43 – A new diamond ramp at the intersection of AZ-202 (Santan Freeway) and South Lindsay Road. Gilbert, AZ 33.282532N, 111.771802W 			
CALIFORNIA	 I-15 Exit 73 – I-15's northbound entrance and exit ramps were reconfigured to connect to Grape Street rather than Railroad Canyon Road. Lake Elsinore, CA 33.660246N, 117.296074W Updates to the road network were made in the following counties: Del Norte, Glenn, Modoc, Plumas, Santa Barbara, Sierra, Siskiyou, Sutter, Tehama, Trinity 			
NEVADA	• Updates to the road network were made in the following couny: Douglas			
UTAH	 US-154 and West 6200 South Interchange – The intersection of US-154 and West 6200 South was reconfigured into an above grade interchange. Salt Lake City, UT 40.638573N, 111.97691W Updates to the road network were made in the following counties: Cache, Daggett, Iron 			

State	TRUCK-SPECIFIC UPDATES		
CALIFORNIA	 Truck through-travel restrictions were updated in the following areas: Bradbury, Colfax, Del Mar 		

CANADA

Province	NEW CONSTRUCTION & OTHER UPDATES		
ALBERTA	• Lower Springbank Road and Township Road 242 Roundabout – The intersection of Lower Springbank Road and Township Road 242 was reconfigured into a roundabout. Calgary, AB <i>51.037158N, 114.246157W</i>		
ONTARIO	• ON-124 and Trim Road Intersection – The intersection of ON-124 and Trim Road was moved 205 feet to the northeast. Ottawa, ON <i>45.500271N</i> , 75.481756W		

MEXICO

There are no changes to report for this region.

PUERTO RICO

There are no changes to report for this region.

US VIRGIN ISLANDS

There are no changes to report for this region.



2022 Q3.2 North America ZIP/Postal Code & City Point Data

Coverage & Statistics

We maintain an extensive database of city points, ZIP codes, and postal codes in order to provide accurate geocoding in all of our products. This data currently covers:

Country	Number of City Points	Number of ZIP/Postal Codes
UNITED STATES	191,266	51,324
PUERTO RICO	2,280 207	
US VIRGIN ISLANDS	251	26
CANADA	18,024	875,873
MEXICO	56,977 120,459	

Summary of Updates

Туре	Summary		
ADDITIONS	 5 new US zip codes or acceptable names 		
	 2 new Mexican postal codes 		
CHANGES	 27 U.S. zip codes changed to better align them with their service area 		
DELETIONS	 3 U.S. zip codes or acceptable names removed 		

Additions

These codes were added to the data as new codes or new acceptable names to an existing code or city location.

U.S. ZIP Codes Added:

- 05452 Essex Junction, VT, Chittenden
- 33708 N Redington Bch, FL, Pinellas
- 33786 Belleair Shore, FL, Pinellas
- 33786 Belleair Shr, FL, Pinellas
- 86047 Dilkon, AZ, Navajo

Mexican Postal Codes Added:

- 34240 Del Maestro, DG, Durango
- 34240 Sante Fe, DG, Durango

Changes

U.S. ZIP Code Changes

ZIP Code Location Adjustments:

The locations of these postal codes were changed to better align them with their service area.

- 32056 Lake City, FL, Columbia
- 32105 Barberville, FL, Volusia
- 32157 Lake Como, FL, Putnam
- 32178 Palatka, FL, Putnam
- 32306 Tallahassee, FL, Leon
- 32401 Panama City, FL, Bay
- 32463 Wausau, FL, Washington
- 32616 Alachua, FL, Alachua
- 32627 Gainesville, FL, Alachua
- 32710 Clarcona, FL, Orange
- 32718 Casselberry, FL, Seminole
- 32853 Orlando, FL, Orange
- 32954 Merritt Island, FL, Brevard
- 32957 Roseland, FL, Indian River
- 33041 Key West, FL, Monroe
- 33318 Fort Lauderdale, FL, Broward
- 33482 Delray Beach, FL, Palm Beach
- 33586 Sun City, FL, Hillsborough
- 33630 Tampa, FL, Hillsborough
- 33835 Bradley, FL, Polk

- 33836 Davenport, FL, Polk
- 33856 Nalcrest, FL, Polk
- 33863 Nichols, FL, Polk
- 33930 Felda, FL, Hendry
- 33944 Palmdale, FL, Glades
- 34679 Aripeka, FL, Pasco
- 34979 Fort Pierce, FL, St. Lucie

Deletions

These codes were removed from the data due to the code's official cancellation by the governing authority; removal of an erroneous duplicate point; a record with an erroneous county; a code's previously acceptable name that is no longer being accepted; or the removal of a record that is found to be a non-city.

U.S. ZIP Codes Removed

- 18690 Dallas, PA, Luzerne
- 33786 Belleair Shores, FL, Pinellas
- 33786 Belleair Shrs, FL, Pinellas



2022 Q3.2 North America SPLC Data

Coverage & Statistics

Standard Point Location Codes (SPLC) are unique numbers assigned to locations originating and receiving freight in North America. Currently we have 112,616 SPLC codes in accordance with the National Motor Freight Traffic Association, which owns and maintains this data.

Summary of Updates

Туре	Summary		
CHANGES	 16 SPLC locations changed to better align them with their service area 		

Changes

The locations of these codes were changed to better align them with their service area.

SPLC Location Corrections:

- 133736000 Essex Junction, VT, Chittenden
- 491873000 Lake Como, FL, Putnam
- 491952000 Barberville, FL, Volusia
- 494240000 Wausau, FL, Washington
- 494580000 Panama City, FL, Bay
- 496473000 Clarcona, FL, Orange
- 496713000 Roseland, FL, Indian River
- 497420000 Aripeka, FL, Pasco
- 497517000 Davenport, FL, Polk
- 497569000 Nalcrest, FL, Polk
- 497654000 Nichols, FL, Polk
- 497798000 Sun City, FL, Hillsborough
- 497946000 Belleair Beach, FL, Pinellas
- 498820000 Palmdale, FL, Glades
- 499267000 Felda, FL, Hendry
- 791164000 Winslow, AZ, Navajo



2022 Q3.2 North America Toll Data

Coverage & Statistics

We maintain 2997 physical toll plaza locations across North America. At each toll plaza, toll costs for cash and discount toll programs, ticket and barrier systems, time of day variations, and vehicle dimensions based on weight, axle count, and trailer count are modeled depending on how the tolling authority set rates.



Toll Discount Programs

Many tolling authorities offer standard discount plans to receive discounted toll rates when traveling on participating roadways. Below is a list of the supported discount programs:

Discount Program	Valid In	Discount Program	Valid In
407 ETR Transponder	ON Canada	GeauxPass	LA
A25 Transponder	QC Canada	Good To Go	WA
A30 EXPRESS Transponder	QC Canada	GO-PASS	со
Beach Express GO VISIT	AL	I-Pass	IL
BreezeBy	OR	K-Tag	KS
Downbeach Express Pass	NJ	Laredo Trade Tag	ТХ
E-Fast Pass	ТХ	LeeWay	FL
E-Pass	ТХ	MACPASS	NS
E-Pass Canada	NS Canada	NC Quick Pass	NC
ExpressPass	NY, ON Canada	NEXPRESS TOLL	MI, ON Canada
EXpressToll	СО	Palmetto Pass (PAL PASS)	SC
EZ Tag	ТХ	Peach Pass	GA
EZPass	DE, IL, IN, KY, ME, MD, MA, NH, NJ, NY, NC, OH, PA, RI, VA, WV	PikePass	ОК
EZPass-MA	МА	RiverLink	IN, KY
EZPass-MD	MD	StraitPASS	PEI Canada
EZPass-ME	ME	SunPass	FL
EZPass-NJ	NJ	TollTag	LA, TX
EZPass-NY	NY	ТхТад	ТХ
EZPass-WV	WV		
FasTrak	CA		

Summary of Updates

Region	Updates to Toll Road		
UNITED STATES			
FLORIDA	Sanibel Island Causeway - rates increase as of 4//2022		
OKLAHOMA	Chickasaw Turnpike – Plate Pay rates increase as of 8/16/2022		
VIRGINIA	Pocahontas Parkway - rates increase as of 4/1/2022		
WASHINGTON	Tacoma Narrows Bridge - rates increase as of 10/1/2022		

Other Toll-Related Updates

The following new road has been added to the map database along with their corresponding toll costs:

 In Illinois, a new toll ramp on the Tri-State Tollway & I 57 opened at 87.687067W, 41.62015N and 87.68696W, 41.616127N on 9/11/2022

Other toll related updates:

• In Louisiana, Leeville Bridge is going AET on 9/1/2022



2022 Q3.2 North America Places Data

Coverage & Statistics

Trimble MAPS products provide the ability to search, display and route to millions of business points of interest. Called "Places," these locations are verified by Data Axle®, a leading provider of business data. Trimble MAPS also maintains a unique set of truck-specific Places including truck stops, intermodal terminals, weigh stations and rest areas. Places are located strategically for truck access and provide a safe way for drivers to access businesses most relevant to them.

	CoPilot	CoPilot Truck	PC*MILER
NORTH AMERICA*	5,930,003	6,172,503	13,214,900

* Most Place coverage currently limited to U.S. and Canada

Truck-Specific Places - Count per Category

This list highlights exclusive Place types from the total Place data available in this dataset:

NUMBER OF PLACES			
BORDER CROSSINGS	3,076		
CAT SCALES™	1,831		
DIESEL EXHAUST FLUID	1,716		
DISTRIBUTION CENTERS	83,822		
MANUFACTURING PLANTS	46,525		
INTERMODAL FACILITIES	287		
LCV LOTS	60		
REST AREAS	2,907		
TRUCK STOPS	7,423		
TRUCK WASHES	641		
WALMART OVERNIGHT PARKING	1,456		
WEIGH STATIONS	1,055		

Summary of Updates

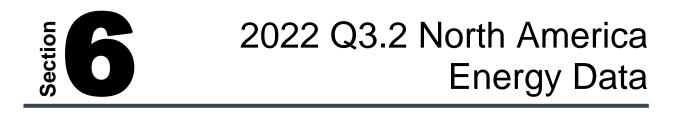
 An update of all Data Axle[®] Places was conducted on all major Place categories in the U.S. and Canada including but not limited to: Hotels, Restaurants, Gas Stations, Entertainment, Medical and Retail.

Truck-Specific Place Updates

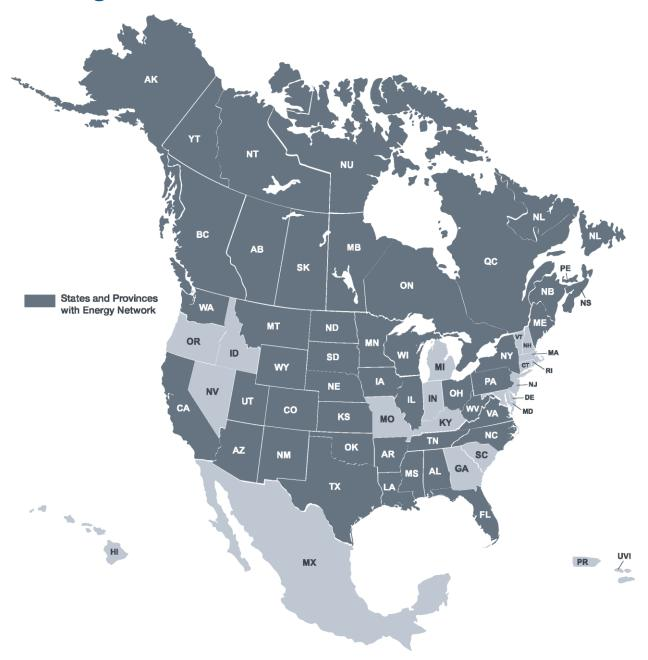
This list highlights exclusive Place types from the total Place data available in this dataset:

SELECT PLACE UPDATES				
BORDER CROSSINGS* All border locations were updated				
DISTRIBUTION CENTERS	1,174 new locations were added to the database			
INTERMODAL FACILITIES	1 new location was added to the database			
TRUCK STOPS	1 new location was added to the database			
MANUFACTURING PLANTS	608 new locations were added to the database			

* Border defined as any changes in jurisdiction between states, provinces or countries.



Coverage & Statistics



The following states/provinces have existing energy network (lease roads) and Places:

REGION	NETWORK	PLACE TYPES		
		WELL	FACILITY	LAND SURVEY ADDRESS
UNITED STATES				
ALABAMA	✓			
ALASKA	✓	✓		
ARIZONA	\checkmark			
ARKANSAS	\checkmark	✓		✓
CALIFORNIA	\checkmark	✓		✓
COLORADO	✓	✓	 ✓ 	\checkmark
FLORIDA	✓			
ILLINOIS	✓			
IOWA	\checkmark			
KANSAS	✓	✓		
LOUISIANA	\checkmark	\checkmark	✓	\checkmark
MAINE	\checkmark			
MINNESOTA	\checkmark			
MISSISSIPPI	\checkmark	\checkmark		\checkmark
MONTANA	\checkmark	\checkmark	✓	\checkmark
NEBRASKA	✓			
NEW MEXICO	✓	✓	✓	✓
NEW YORK	✓	✓		
NORTH	\checkmark			
CAROLINA				
NORTH DAKOTA	✓	✓	 ✓ 	✓
OHIO	✓	✓		\checkmark
OKLAHOMA	✓	✓	 ✓ 	✓
PENNSYLVANIA	✓	✓		
SOUTH DAKOTA	✓			
TENNESSEE	✓			
TEXAS	✓	✓		
UTAH	✓	✓	✓	✓
VIRGINIA	✓			
WASHINGTON	✓			
WEST VIRGINIA	✓	✓		
WISCONSIN	✓			
WYOMING	✓	✓	 ✓ 	✓
CANADA				
ALBERTA	\checkmark	\checkmark	✓	\checkmark
BRITISH	✓	✓	✓	✓
COLUMBIA			· ·	
MANITOBA	✓	✓		✓
NEW	\checkmark			
BRUNSWICK				
NEW LABRADOR	✓			

NORTHWEST	1		
TERRITORIES	v		
NOVA SCOTIA	\checkmark		
NUNAVUT	\checkmark		
ONTARIO	\checkmark		
PRINCE EDWARD			
ISLAND	v		
QUEBEC			
SASKATCHEWAN	\checkmark	✓	\checkmark
YUKON			
TERRITORY			

Section

Contact Information

Contact

PC*MILER Technical Support

- H: 8:00 AM 5:00 PM Eastern Time, Monday-Friday, except U.S. holidays
- P: 800-377-6453, ext. 2
- **P:** 609-683-0220, ext. 2 (outside the U.S.)
- W: https://support.pcmiler.com

PC*MILER Sales

- H: 9:00 AM 5:00 PM Eastern Time, Monday-Friday, except U.S. holidays
- P. 800-377-6453, ext. 1
- P: 609-683-0220, ext. 1 (outside the U.S.)
- W: Contact Us

About Trimble MAPS

Trimble MAPS provides global map-centric technology dedicated to transforming journeys through innovative routing, scheduling, visualization and navigation solutions. Built on map data and a routing engine designed specifically for commercial vehicles, its development platform and trusted products are made for a broad range of industries, workforces and fleets of all sizes. The Trimble MAPS brands including PC*MILER, CoPilot and Appian are the foundation for safe and efficient journeys worldwide—one driver, one vehicle, one fleet at a time. Trimble MAPS is a Division of Trimble: maps.trimble.com.

